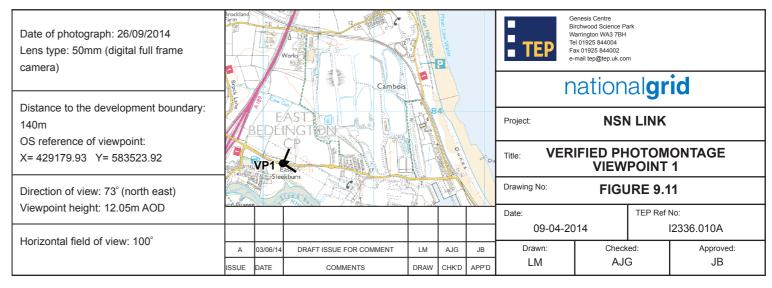


Existing ViewExisting view east along Brock Lane



Viewing Information

This is a composite image made up of 4 No. 50mm photographs joined together horizontally to form an overall field of view which is wider than that seen in detail by the human eye.





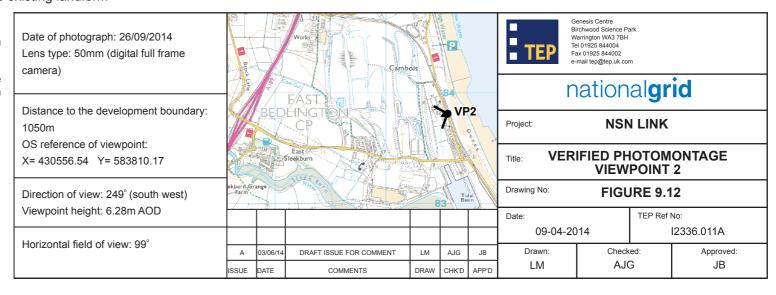
Existing viewExisting view west from coastal road close to Cambois First School



NB: The converter station would not be visible in this view. The outline indicates the position of the buildings behind the existing landform

Viewing Information

This is a composite image made up of 4 No. 50mm photographs joined together horizontally to form an overall field of view which is wider than that seen in detail by the human eye.



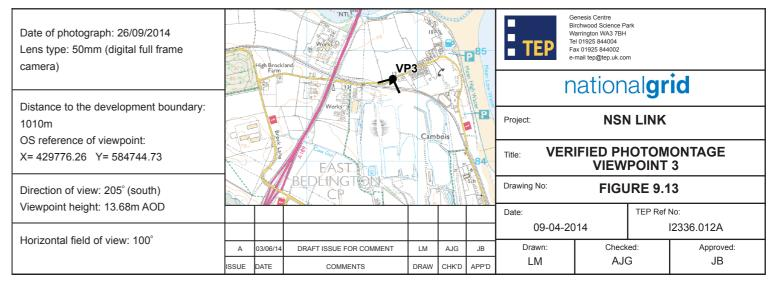


Existing viewExisting view south west from Wembley Gardens



Viewing Information

This is a composite image made up of 4 No. 50mm photographs joined together horizontally to form an overall field of view which is wider than that seen in detail by the human eye.



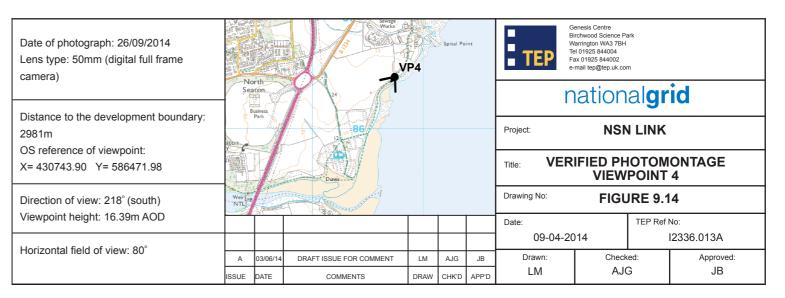


Existing viewExisting view south west from coastal footpath south of Newbiggin-by-the-Sea



Viewing Information

This is a composite image made up of 4 No. 50mm photographs joined together horizontally to form an overall field of view which is wider than that seen in detail by the human eye.



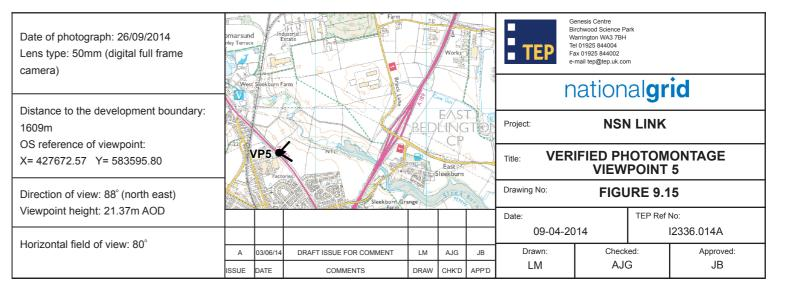


Existing viewExisting view east from field entrance along the A1147



Viewing Information

This is a composite image made up of 4 No. 50mm photographs joined together horizontally to form an overall field of view which is wider than that seen in detail by the human eye.





Existing viewExisting view north west from Cowley Road in Blyth Riverside Business Park



Viewing Information

This is a composite image made up of 4 No. 50 mm photographs joined together horizontally to form an overall field of view which is wider than that seen in detail by the human eye.

